

555 East Loockerman St. Dover, Delaware 19901

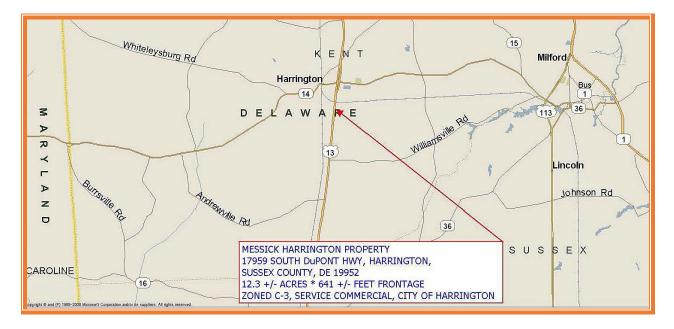
Phone: 302.736.2710 Fax: 302.736.2715

www.mcginnisrealty.com

MESSICK HARRINGTON PROPERTY 17959 SOUTH DUPONT HWY, HARRINGTON, KENT COUNTY, DELA 19952 OFFICE FILE #217295 * MLS # 7102905



SALE PRICE \$ 1,050,000 * \$ 1.96 +/- PER SQUARE FOOT * \$ 85,400 +/- PER ACRE



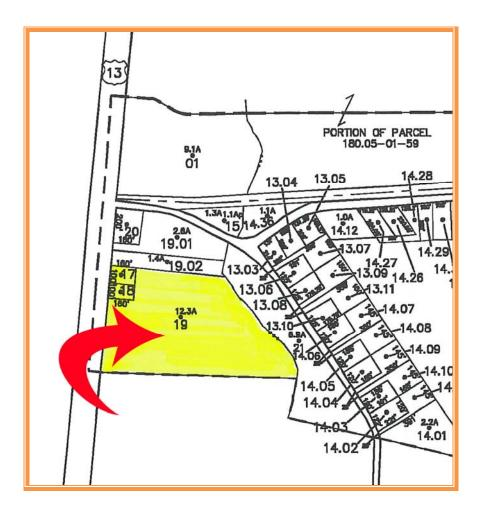
ALL INFORMATION SUBMITTED SUBJECT TO ERRORS AND MODIFICATIONS. ALL INFORMATION CONTAINED HEREIN OBTAINED FROM RELIABLE SOURCES BUT NOT GUARANTEED. PROSPECTIVE PURCHASERS SHOULD VERIFY ALL INFORMATION SUBMITTED. LISTING BROKERAGE REPRESENTS SELLER. PAGE 1 OF 5 PAGES

Tax Map Identification	MN09 - 180.00 - 02 - 17.00 MN09 - 180.00 - 02 - 19.00				
Deed Reference	D8361 - 107 D8361 - 107		P17 P19		
Zoning	C-3, SERVICE COMMERCIAL ZONE, CITY OF HARRINGTON				
Floor Rate Insurance Map	100001C0	337H, Zon	e X, May 5, 200	3	
Census Trac	430				
			sq ft West Water St	12.306 reet	acres
-	200.00 159.77		sq ft West Water St		acres P17
-	440.99 1,158.97	504,102 North Side	sq ft West Water St	11.573 reet	acres P19
City Tax					
Assessment	Per Sq Ft	Rate	Tax	Per Sq Ft	
\$13,334	\$0.02	\$1.0600	\$141.34	\$0.00	P17
\$264,667	\$0.49	\$1.0600	\$2,805.47	\$0.01	P19
\$278,001	\$0.52	\$1.0600	\$2,946.81	\$0.01	TOTAL CITY TAX
County Tax					
Assessment	Per Sq Ft	Rate	Tax	Per Sq Ft	
\$4,900	\$0.01	\$2.1053	\$103.16	\$0.00	P17
\$154,400	\$0.29	\$2.1053	\$3,250.58	\$0.01	P19
\$159,300	\$0.30	\$2.1053	\$3,353.74	\$0.01	TOTAL COUNTY TAX
TOTAL PROPERTY TAX			\$6,300.55	\$0.01	

COMMUNICATIONS TOWER LEASE EXTENDS WITH RENEWALS TO OCTOBER, 2034 ANNUAL RENT CURRENTLY \$ 16,391 ANNUALLY, \$ 1,366 MONHLY ABILITY TO EXTEND TERM OR CAPITALIZE THE LEASE



ALL INFORMATION SUBMITTED SUBJECT TO ERRORS AND MODIFICATIONS. ALL INFORMATION CONTAINED HEREIN OBTAINED FROM RELIABLE SOURCES BUT NOT GUARANTEED. PROSPECTIVE PURCHASERS SHOULD VERIFY ALL INFORMATION SUBMITTED. LISTING BROKERAGE REPRESENTS SELLER. PAGE 2 OF 5 PAGES





VIEW EAST FROM SOUTH DUPONT HWY THROUGH MEDIAN CUT

ALL INFORMATION SUBMITTED SUBJECT TO ERRORS AND MODIFICATIONS. ALL INFORMATION CONTAINED HEREIN OBTAINED FROM RELIABLE SOURCES BUT NOT GUARANTEED. PROSPECTIVE PURCHASERS SHOULD VERIFY ALL INFORMATION SUBMITTED. LISTING BROKERAGE REPRESENTS SELLER. PAGE 3 OF 5 PAGES

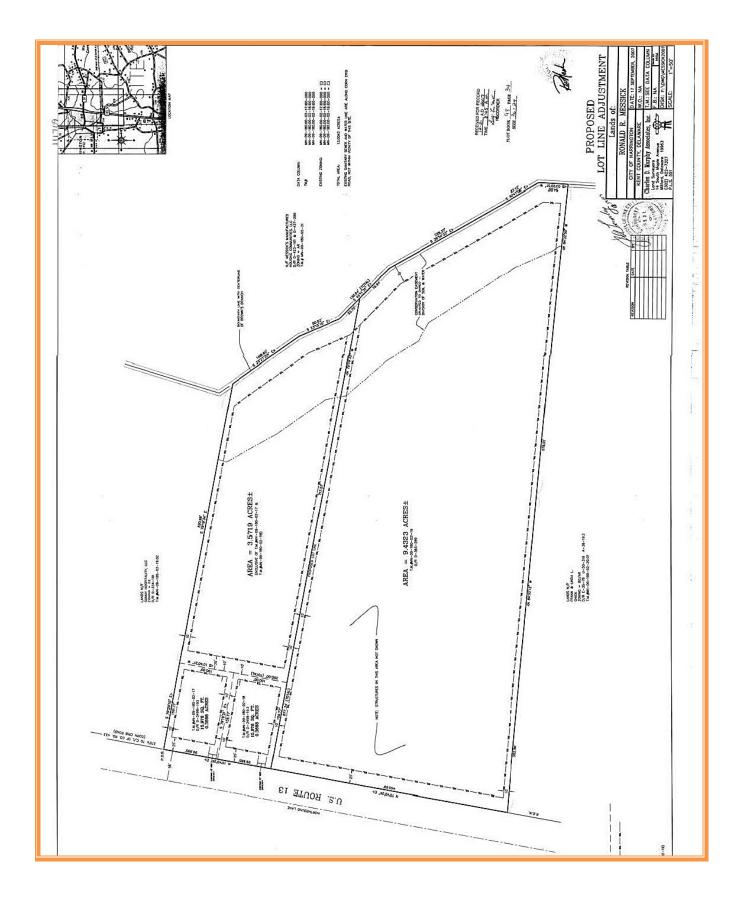


VIEW EAST OF PROPERTY FROM WEST SIDE OF DUPONT HWY



VIEW OF LEASED COMMUNICATIONS TO WER

ALL INFORMATION SUBMITTED SUBJECT TO ERRORS AND MODIFICATIONS. ALL INFORMATION CONTAINED HEREIN OBTAINED FROM RELIABLE SOURCES BUT NOT GUARANTEED. PROSPECTIVE PURCHASERS SHOULD VERIFY ALL INFORMATION SUBMITTED. LISTING BROKERAGE REPRESENTS SELLER. PAGE 4 OF 5 PAGES



ALL INFORMATION SUBMITTED SUBJECT TO ERRORS AND MODIFICATIONS. ALL INFORMATION CONTAINED HEREIN OBTAINED FROM RELIABLE SOURCES BUT NOT GUARANTEED. PROSPECTIVE PURCHASERS SHOULD VERIFY ALL INFORMATION SUBMITTED. LISTING BROKERAGE REPRESENTS SELLER. PAGE 5 OF 5 PAGES