

555 East Loockerman St. Dover, Delaware 19901

Phone: 302.736.2710 Fax: 302.736.2715

www.mcginnisrealty.com

LAKELAND WEST CAPITAL PROPERTY
136 DELAWARE AVE, HARRINGTON, KENT COUNTY, DELA 19952
FILE #218309 \* MLS # 7229868



\$185,000 \* \$7.75 +/- PER SF LAND \* \$84 +/- PER SF BLDG AREA



## Tax Map Identification MN00 - 171.00 - 01 - 37.00 - 00001

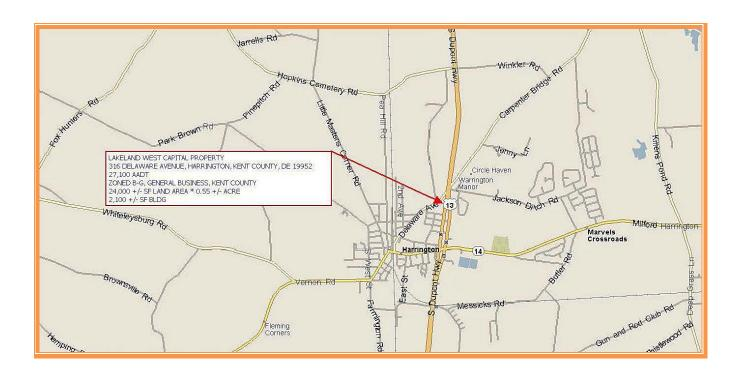
Deed Reference D9186 - 252

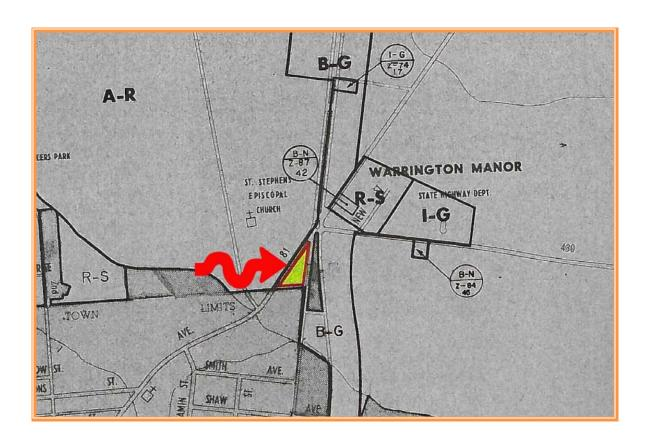
Zoning BG, GENERAL BUSINESS, KENT COUNTY

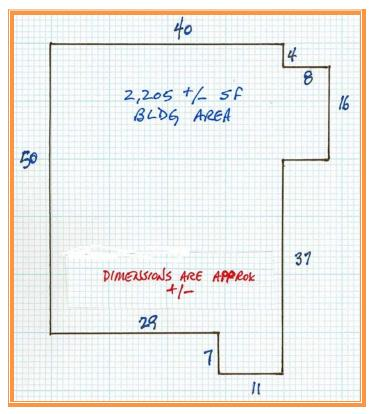
Census Tract 430

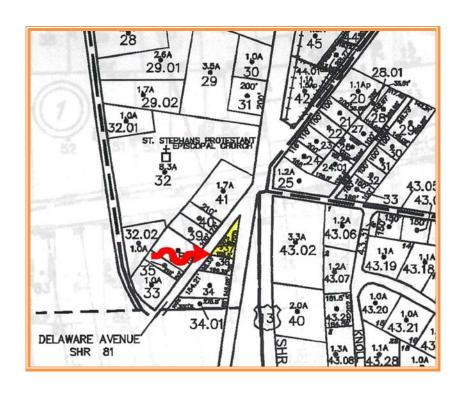
Flood Hazard Map 10001C0337J; Zone X, JUL7 7, 2014

Land Area Fronta Dep		23,923 ft +/- ft +/-	sq ft +/- 0.549 acre DuPont Hwy Delaware Avenue
Bldg Area (sq ft) wid dep		2,205 ft +/- ft +/-	sq ft +/-
Coverage Rat	io	9.22%	
Parking Spac	es	2	
Parking Rat	io	0.27	per 300 sf
City Tax Assessment \$0	Per Sq Ft \$0.00	<b>Rate</b> \$0.405	Tax Per Sq Ft \$0.00 \$0.00
County Tax Assessment \$63,500	Per Sq Ft \$28.80	<b>Rate</b> \$2.1383	Tax Per Sq Ft \$1,357.82 \$0.62
TOTAL PROPERTY TAX			\$1,357.82 \$0.62









Maint		End of	Beginning Point		Year	
Road	Route Number	Section	and Break Point	2017	Last	Traffic
No.	or Road Name	Mileage	Identifier	AADT	Counted	Group
K 5	U.S. 13, S.DUPONT HW		DEL. 14, RD. 36			
K 5	US. 13, S.DUPONT HWY	0.69	RD. 35, CARPENTER BR	27077	12	5
K 5	US. 13, S.DUPONT HWY	5.76	DEL. 12, RD. 34	22585	12	5
K 5	US. 13, S.DUPONT HWY	6.17	FELTON LIMITS	22963	13	5
K 5	US. 13, S.DUPONT HWY	8.50	CANTERBURY RD., RD.	34678	12	5
K 6	U.S. 13, S.DUPONT HW		SUSSEX COUNTY LINE			
K 6	US. 13, S.DUPONT HW	2.26	SCHOOL ST., RD. 117	26320	14	5
K 6	US. 13, S.DUPONT HWY	6.23	DEL. 14, RD. 36	21385	12	5
K 7	BAY RD.		RD. 356, E.B., DEL.			
K 7	BAY RD.	0.68	RD . 356 E.B	22024	14	2
K 7	BAY RD.	1.01	LAFFERTY LN., RD. 34	20730	17	2





