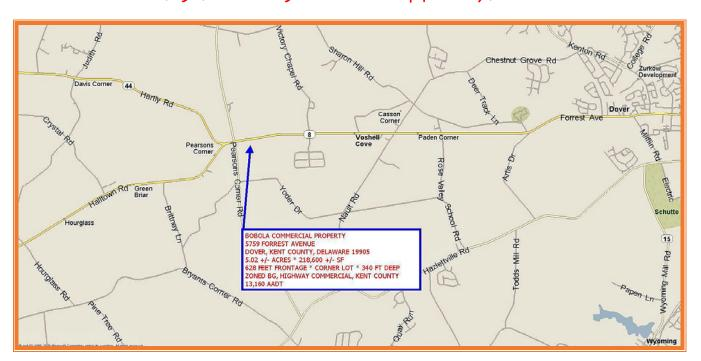


BOBOLA COMMERCIAL PROPERTY 5759 FORREST AVENUE, DOVER, KENT COUNTY, DELA 19904 OFFICE FILE #222363 * MLS # DEKT2010852



SALE PRICE \$1,290,000 * \$ 5.90 +/- PER 50 FT * \$257,100 +/- PER ACRE



Tax Map Identification WD - 00 - 07400 - 02 - 0906 - 0001

Deed Reference D112 - 021

Zoning BG - GENERAL BUSINESS, KENT COUNTY

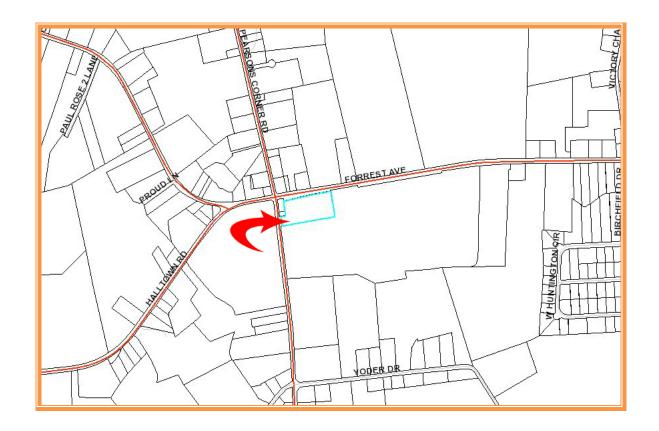
Census Tract 418

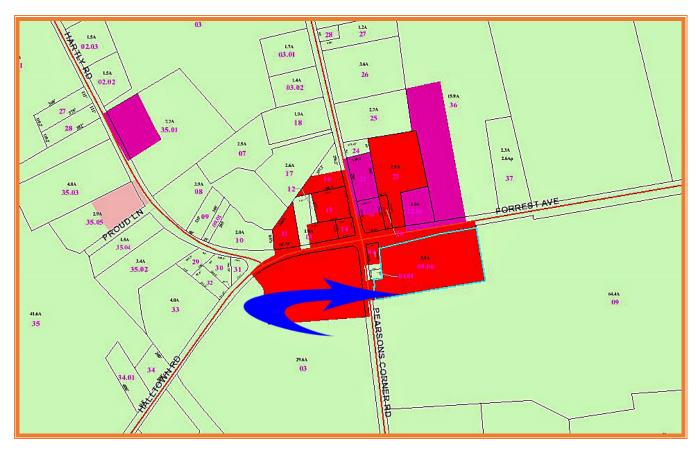
Flood Hazard Map 10001C0145H; Zone X, MAY 5, 2003

Land Area	Frontage Depth Frontage	628.00 340.00 256.29	218,597 If +/- If +/- If +/-	sq ft +/- Forrest Aven Pearsons Co		acre
Bldg Area (sq ft)			0	sq ft +/-		
	Coverage Ratio		0.00%			
	Parking Spaces		0			
	Parking Ratio		0.00	per	1000	sq ft +/-
City Tax Assessment \$0		Per Sq Ft \$0.00	Rate \$0.000	Tax \$0.00	Per Sq Ft \$0.00	Land
County Tax Assessment \$0		Per Sq Ft \$0.00	Rate \$2.7742	Tax \$0.00	Per Sq Ft \$0.00	Land
TOTAL PROPERTY TAX				\$0.00	\$0.00	Land



TRAFFIC COUNT MAP

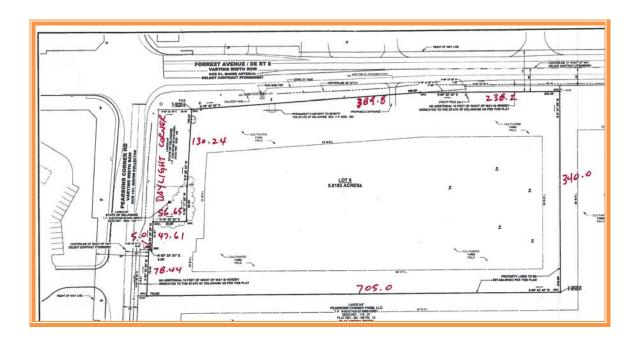








VIEW FROM WEST LOOKING NORTH





VIEW FROM EAST LOOKING WEST



VIEW FROM WEST LOOKING EAST

ALL INFORMATION SUBMITTED SUBJECT TO ERRORS AND MODIFICATIONS. ALL INFORMATION CONTAINED HEREIN OBTAINED FROM RELIABLE SOURCES BUT NOT QUARANTEED. PROSPECTIVE PURCHASERS SHOULD VERIFY ALL INFORMATION SUBMITTED. LISTING BROKERAGE REPRESENTS SELLER. PAGE 5 OF 5 PAGES