

555 East Loockerman St. Dover, Delaware 19901

Phone: 302.736.2710 Fax: 302.736.2715

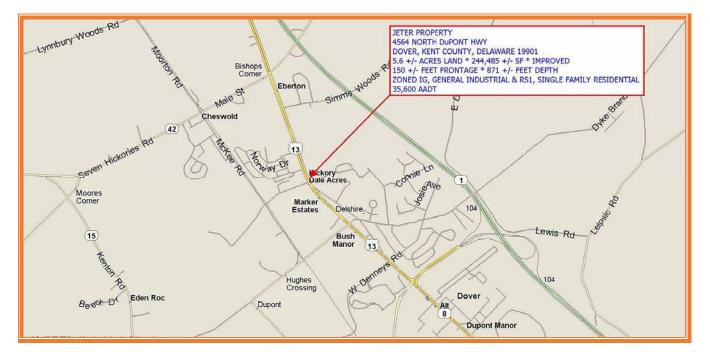
www.mcginnisrealty.com

JETER PROPERTY

4564 NORTH DUPONT HWY, DOVER, KENT COUNTY, DELA 19904 OFFICE FILE #223376 * MLS # DEKT2018083



3ALE PRICE \$1,682,000 * \$ 6.88 +/- PER 30 FT * \$299,700 +/- PER ACRE



ALL INFORMATION SUBMITTED SUBJECT TO ERRORS AND MODIFICATIONS. ALL INFORMATION CONTAINED HEREIN OBTAINED FROM RELIABLE SOURCES BUT NOT GUARANTEED. PROSPECTIVE PURCHASERS SHOULD VERIFY ALL INFORMATION SUBMITTED. LISTING BROKERAGE REPRESENTS SELLER. PAGE 1 OF 5 PAGES

LC - 00 - 047.03-01 - 0300 - 00001 P03 LC - 00 - 047.03-01 - 0400 - 00001 P04 LC - 00 - 047.03-01 - 0500 - 00001 P05 LC - 00 - 047.03-01 - 0600 - 00001 P06 Deed Reference S - 29 - 326 P02 D9131 - 249 P03
LC - 00 - 047.03-01 - 0500 - 00001 P05 LC - 00 - 047.03-01 - 0600 - 00001 P06 Deed Reference S - 29 - 326 P02
LC - 00 - 047.03-01 - 0600 - 00001 P06 Deed Reference S - 29 - 326 P02
Deed Reference S - 29 - 326 P02
F - 23 - 348 P04
D8415 - 25 P05
S - 29 - 326 P06
Zoning IG, GENERAL INDUSTRIAL, KENT COUNTY P02

IG, GENERAL INDUSTRIAL, KENT COUNTY P03 IG, GENERAL INDUSTRIAL, KENT COUNTY P04 RS1, SINGLE FAMILY RES, KENT COUNTY P05 IG, GENERAL INDUSTRIAL, KENT COUNTY P06

Census Tract 405.01

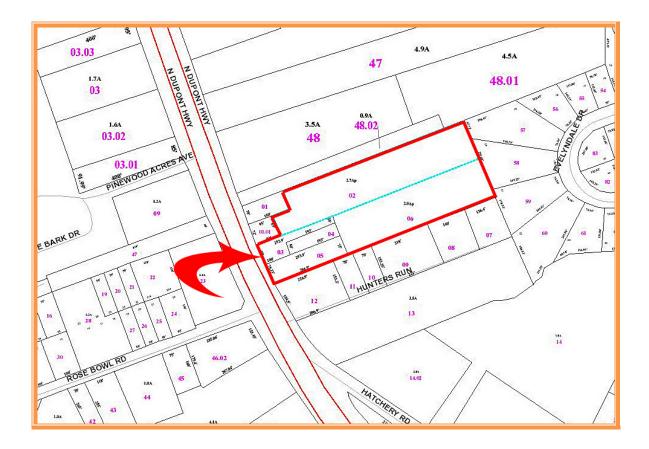
Flood Hazard Map 10001C0154H; ZONE X, MAY 5, 2003

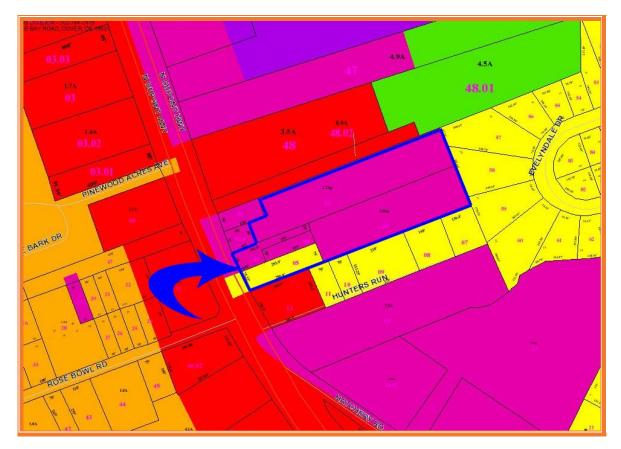
Land Area Fr	ontage Depth	150.33 871.20	244,485 lf +/- lf +/-	sq ft +/-	5.613	acres +/-
Bldg Area (sq ft)			0	sq ft +/-		
Coverag	e Ratio		0.00%			
Parking	Spaces		0			
Parkin	g Ratio		0.00	per	1000	sq ft +/-
City Tax Assessment \$0		Per Sq Ft \$0.00	Rate \$0.415	<mark>Тах</mark> \$0.00	Per Sq Ft \$0.00	Land
County Tax Assessment \$140,000		Per Sq Ft \$0.57	Rate \$2.8790	Tax \$4,030.60	Per Sq Ft \$0.02	Land
TOTAL PROPERTY TAX				\$4,050.00	\$0.02	Land



TRAFFIC COUNT MAP

ALL INFORMATION SUBMITTED SUBJECT TO ERRORS AND MODIFICATIONS. ALL INFORMATION CONTAINED HEREIN OBTAINED FROM RELIABLE SOURCES BUT NOT GUARANTEED. PROSPECTIVE PURCHASERS SHOULD VERIFY ALL INFORMATION SUBMITTED. LISTING BROKERAGE REPRESENTS SELLER. PAGE 2 OF 5 PAGES





ALL INFORMATION SUBMITTED SUBJECT TO ERRORS AND MODIFICATIONS. ALL INFORMATION CONTAINED HEREIN OBTAINED FROM RELIABLE SOURCES BUT NOT GUARANTEED. PROSPECTIVE PURCHASERS SHOULD VERIFY ALL INFORMATION SUBMITTED. LISTING BROKERAGE REPRESENTS SELLER. PAGE 3 OF 5 PAGES

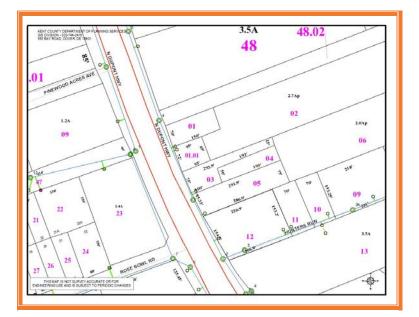




VIEW FROM WEST LOOKING SOUTHEAST



ALL INFORMATION SUBMITTED SUBJECT TO ERRORS AND MODIFICATIONS. ALL INFORMATION CONTAINED HEREIN OBTAINED FROM RELIABLE SOURCES BUT NOT GUARANTEED. PROSPECTIVE PURCHASERS SHOULD VERIFY ALL INFORMATION SUBMITTED. LISTING BROKERAGE REPRESENTS SELLER. PAGE 4 OF 5 PAGES





REAR LAND VIEW FROM WEST LOOKING EAST AWAY FROM HWY



REAR LAND VIEW FROM EAST LOOKING WEST TO HWY

ALL INFORMATION SUBMITTED SUBJECT TO ERRORS AND MODIFICATIONS. ALL INFORMATION CONTAINED HEREIN OBTAINED FROM RELIABLE SOURCES BUT NOT GUARANTEED. PROSPECTIVE PURCHASERS SHOULD VERIFY ALL INFORMATION SUBMITTED. LISTING BROKERAGE REPRESENTS SELLER. PAGE 5 OF 5 PAGES