

555 East Loockerman St. Dover, Delaware 19901

Phone: 302.736.2710 Fax: 302.736.2715

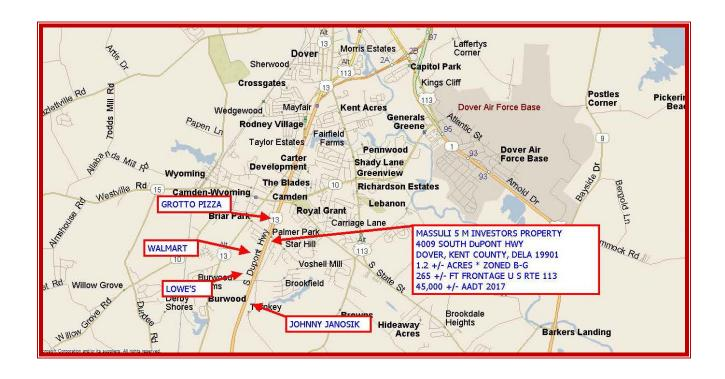
www.mcginnisrealty.com

MASSULI 5 M INVESTORS PROPERTY 4009 SOUTH DUPONT HWY, DOVER, KENT COUNTY, DELA 19901 OFFICE FILE #: 212158 * MLS #: 7271371



SALE PRICE \$ 495,000 * \$ 9.50 +/- PER SQUARE FOOT * \$412,500 +/- PER ACRE

Maint Road No.	Route Number or Road Name	End of Section Mileage	Beginning Point and Break Point Identifier	2017 AADT	Year Last Counted	Traffic Group
K 16	DEL. 8. N. LITTLE CR	2.86	END DOVER LIMITS	1136	15	6
K 16	DEL. 8, N. LITTLE CR	4.29	S. LITTLE CREEK LIMI	862	15	6
K 16	MAIN ST., LITTLE CRE	4.35	DEL. 9. RD. 15	2191	15	6
K 16	MAIN ST., LITTLE CRE	5.17	END. LITTLE RIVER	2047	15	6
K 17	DEL. 9, BAYSIDE DR.		U.S. 113, RD, 7			
K 17	DEL. 9, BAYSIDE DR.	0.16	S.E. DOVER LIMITS	1707	10	6
K 17	DEL. 9, BAYSIDE DR.	0.63	S.E. DOVER LIMITS	3403	15	6
K 17	DEL. 9, BAYSIDE DR.	4.17	S. LITTLE CREEK LIMI	1551	15	6
K 23	FOREST ST., DOVER		DEL, 8, DIVISION ST.			
K 23	FOREST ST., DOVER	0.32	WEST ST.	9662	13	2
K 23	FOREST ST., DOVER	0.43	W. LOOCKERMAN ST.	10053	15	2
K 23	W. LOOCKERMAN ST., D	0.62	U.S. 13A, GOVERNORS	9049	12	2
K 23	E. LOOCKERMAN ST., D	0.76	STATE ST. RD 27	8205	17	2
K 23	E. LOOCKERMAN ST., D	0.94	LEGISLATIVE AVE.	11203	12	2
K 23	E. LOOCKERMAN ST., D	1.38	U.S. 13, RD. 7	7909	13	2
K 23A	HUNN RD., DOVER		S. LITTLE CREEK RD.			
K 23A	HUNN RD., DOVER	0.35	LOOCKERMAN ST.	176	15	3
K 24	U.S. 13, S. DUPONT H		CANTERBURY RD., RD.			
K 24	US. 13, S. DUPONT HW	4.67	S. CAMDEN LIMITS	32652	12	2
K 24	US. 13, S. DUPONT HW	4.83	DEL. 10, CAMDEN-WYOM	44991	12	2
K 24	US. 13, S. DUPONT HW	4.96	N. CAMDEN LIMITS	46689	14	2
K 24	US. 13, S. DUPONT HW	5.24	CABOOSE RD., RD. 4A	45736	14	2



Tax Map Identification NM - 094.15 - 04 - 16.00

Deed Reference D5696 - 184

Zoning B-G, GENERAL BUSINESS, KENT COUNTY

Floor Rate Insurance Map 10001C0231H, Zone X, May 5, 2003

Census Tract 417.02

Land Area 52,272 sq ft +/- 1.200 acres

Frontage 265.55 feet +/-Depth 228,97 feet +/-

Total City Tax

Total County Tax

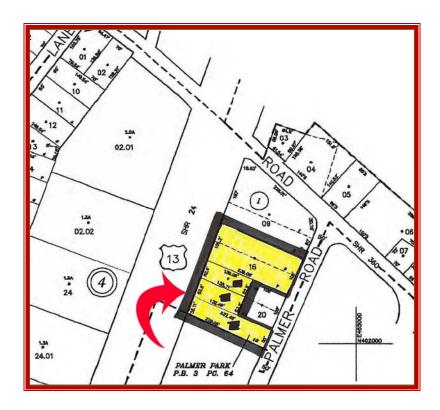
 Assessment
 Per Sq Ft
 Rate
 Tax
 Per Sq Ft

 \$43,600
 \$0.83
 \$1.8941
 \$825.83
 \$0.02

TOTAL PROPERTY TAX \$825.83 \$0.02



MASSULI 5 M INVESTORS PROPERTY FRONTING THE EAST SIDE OF U S ROUTE 13 SOUTH DUPONT HIGHWAY, A SHORT DISTANCE SOUTH OF VOSHELL MILL ROAD

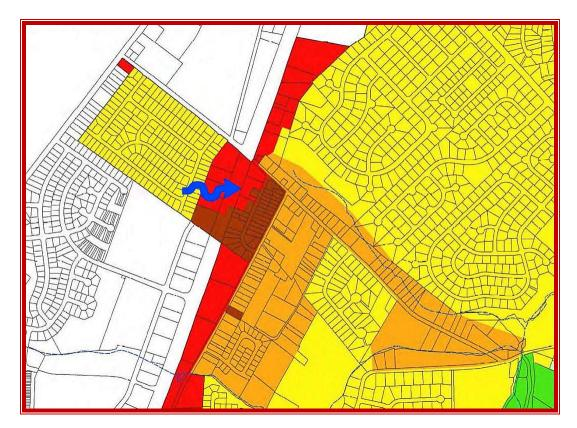




MASSULI 5 M INVESTORS PROPERTY VIEW OF SHARED ENTRANCE WITH WAFFLE HOUSE; PROPERTY ALSO FRONTS PALMER ROAD AT EAST



MASSULI 5 M INVESTORS PROPERTY VIEW OF SHARED ENTRANCE WITH WAFFLE HOUSE; EASEMENT PROVIDES ACCESS TO STAR HILL ROAD



MASSULI 5 M INVESTORS PROPERTY KENT COUNTY ZONING MAP PROPERTY IS ZONED B-G, GENERAL BUSINESS IN KENT COUNTY JURISDICTION



MASSULI 5 M INVESTORS PROPERTY VIEW LOOKING NORTH ALONG ROUTE 13 FRONTAGE TOWARDS CAMDEN

