

555 East Loockerman St. Dover, Delaware 19901

Phone: 302.736.2710 Fax: 302.736.2715

www.mcginnisrealty.com

MCGINNIS PARTNERS PROPERTY 154 SOUTH GOVERNORS AVE, DOVER, KENT COUNTY, DELAWARE 19904 FILE #201122 * MLS # N/A



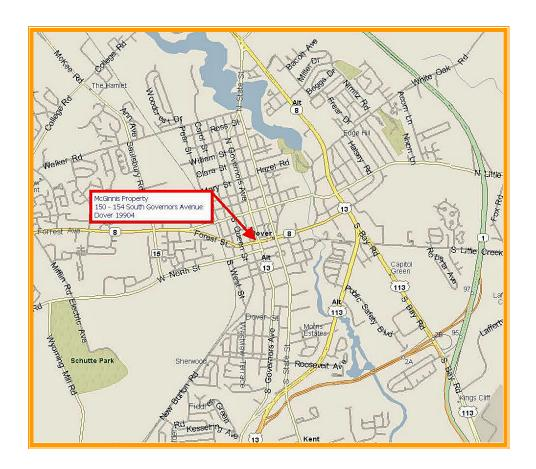
SIZE OF SPACE	1,909	sq ft +/-
BASE RENT	\$15.00	PSF
YEAR #1 BASE RENT	\$28,635	
ANNUAL INFLATOR	3.00%	
APPROX PASS-THRU CHARGES	\$0.91	PSF
YEAR #1 TOTAL ANNUAL RENT	\$15.91	PSF
YEAR #1 ANNUAL RENT	\$30,376	
YEAR #1 MONTHLY RENT	\$2,531.36	

Tax Map Identification ED05-077.09-01-56.00

Deed Reference D3396 - 306

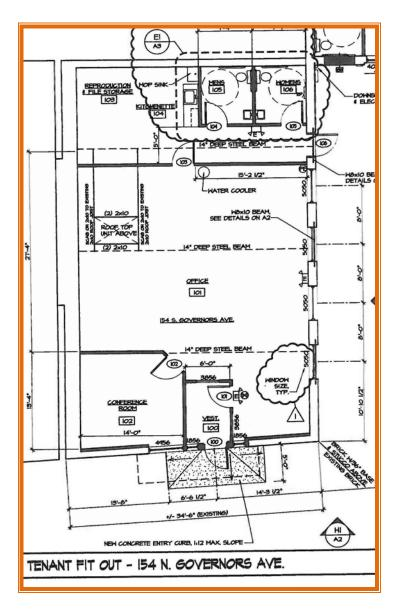
Zoning C - 2, Neighborhood Commercial, City of Dover

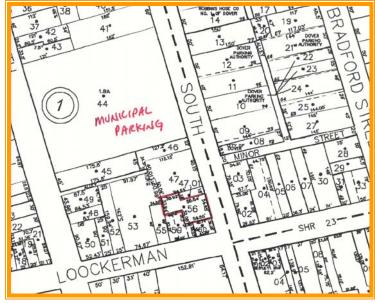
Land Area Frontage Depth	54.65 98.47	4,581 ft +/- ft +/-	sq ft +/-	0.105 acre	
Bldg Area (sq ft)	3,447	sq ft +/-			
152 154		1,538 1,909	sq ft +/- sq ft +/-	44.62% 55.38%	
Coverage Ratio		75.25%			
Parking Spaces		0			
Parking Ratio		0.00	per 500 sf		
City Tax Assessment \$264,700 \$264,700 \$264,700 County Tax Assessment \$41,300 TOTAL PROPERTY TAX HAZARD INSURANCE PASS THRU CHARGES JULY 2009	Per Sq Ft \$76.79 \$76.79 \$76.79 Per Sq Ft \$11.98	Rate \$0.338 \$0.063 \$0.401 Rate \$2.2089	Tax \$894.16 \$167.82 \$1,061.98 Tax \$912.28 \$1,974.25 \$1,170.00	Per Sq Ft \$0.26 PROPERTY \$0.05 BID I \$0.31 TOTAL Per Sq Ft \$0.26 \$0.57 \$0.34	
PROPERTY TAXES	\$0.57				
PROPERTY INSURANCE	\$0.34				
TOTAL	\$0.91				
TOTAL 152	\$0.91	1,538	\$1,402.92	\$116.91	
TOTAL 154	\$0.91	1,909	\$1,741.33	\$145.11	





ALL INFORMATION SUBMITTED SUBJECT TO ERRORS AND MODIFICATIONS. ALL INFORMATION CONTAINED HEREIN OBTAINED FROM RELIABLE SOURCES BUT NOT GUARANTEED. PROSPECTIVE PURCHASERS SHOULD VERIFY ALL INFORMATION SUBMITTED. LISTING BROKERAGE REPRESENTS SELLER. PAGE 3 OF 5 PAGES







NOTES

- 1. TAX MAP PARCEL NO. ED-05-077.09-01-56.00-000
- 2. ZONING: C-2 (FRONT YARD: 0'; MIN. SIDE YARD: 0'; REAR YARD: 0')
- 3. SELLER: WINNING GUAN & JIA YING LI (DEED REFERENCE D/332/62)
- 4. LOT AREA = 4,581 SQ.FT. (0.1052 ACRES)
- 5. DATE OF FIELD SURVEY- 8/24/06
- 6. PROPERTY MAY BE SUBJECT TO RESTRICTIONS AND EASEMENTS DESCRIBED IN DEED RESTRICTIONS OR AS FOUND IN SUBSEQUENT TITLE SEARCH.
- THIS PLAN SHALL NOT BE REPRODUCED, TRANSMITTED OR COPIED WITHOUT THE WRITTEN PERMISSION OF THE ENGINEER RESPONSIBLE FOR ITS CONTENTS.
- 8. BUILDING STRUCTURE LOCATING DIMENSIONS SHOWN ARE FOR THE PURPOSE OF CHECKING COMPLIANCE WITH ZONING & DEED RESTRICTIONS ONLY. NO LIABILITY WILL BE ACCEPTED IF THESE DISTANCES ARE USED FOR ANY OTHER PURPOSE
- DECLARATION IS MADE TO ORIGINAL PURCHASER OF SURVEY. SURVEY IS NOT TRANSFERABLE TO ADDITIONAL INSTITUTIONS OR SUBSEQUENT OWNERS. SURVEY IS VALID ONLY IF PRINT HAS ORIGINAL SEAL AND SIGNATURE OF ENGINEER.
- 10. NO TITLE EXAMINATION FURNISHED TO OR PERFORMED BY THE PREPARERS HEREOF.

PARCEL SURVEY PLAN

OF

150-154 WEST LOOCKERMAN STREET DOVER, DE FOR

PHILIP J. MCGINNIS