

555 East Loockerman St. Dover, Delaware 19901

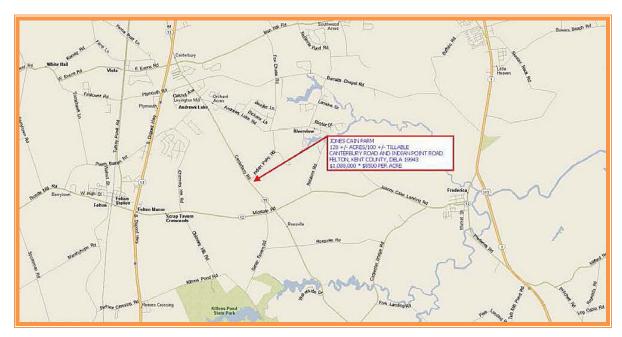
Phone: 302.736.2710 Fax: 302.736.2715

www.mcginnisrealty.com

## JONES CAIN FARM CANTERBURY ROAD & INDIAN POINT ROAD, FELTON, KENT COUNTY, DELA 19943 FILE #201131 \* MLS # 5924129



AGRICULTURAL LAND FOR SALE
128 +/- ACRES \* 101 +/- ACRES TILLABLE (79% +/-)
\$1,088,000 \* \$8,500 PER ACRE OVERALL



ALL INFORMATION SUBMITTED SUBJECT TO ERRORS AND MODIFICATIONS. ALL INFORMATION CONTAINED HEREIN OBTAINED FROM RELIABLE SOURCES BUT NOT GUARANTEED. PROSPECTIVE PURCHASERS SHOULD VERIFY ALL INFORMATION SUBMITTED. LISTING BROKERAGE REPRESENTS SELLER. PAGE 1 OF 4 PAGES

## Tax Map Identification SM00 - 130.00 - 01 - 70.00

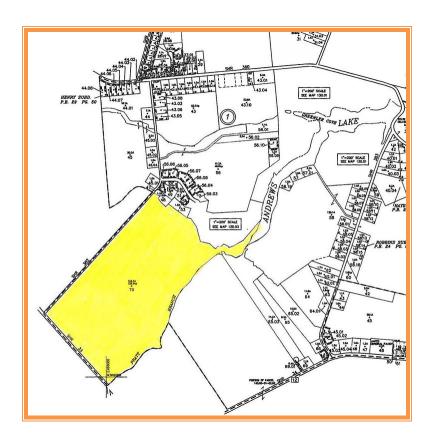
Deed Reference WW - 4 -349

Zoning A - C, AGRIC CONSERVATION, KENT COUNTY

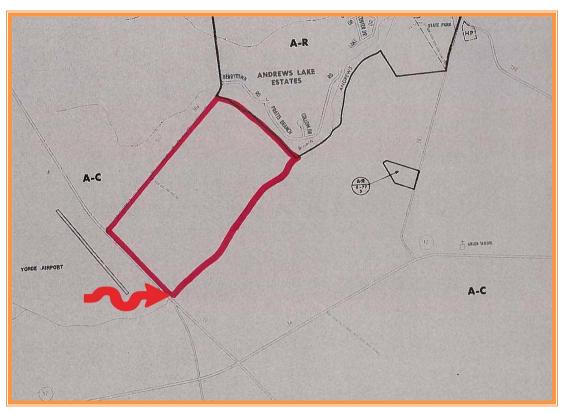
Census Tract 417

Flood Hazard Map 10001C0245H, Zone X; May 5, 2003

Land Area Frontage, Canterbury Road Frontage, Indian Point Road	913.00 1,580.00	5,575,680 ft +/- ft +/-	sq ft +/-	128.000	acres
Tillable Acreage		4,382,136	sq ft +/-	100.600	acres
Tillable Percentage		78.59%			
City Tax					
Assessment	Per Sq Ft	Rate	Tax	Per Sq Ft	
\$0	\$0.00	\$0.000	\$0.00	\$0.00	
County Tax					
Assessment	Per Sq Ft	Rate	Tax	Per Sq Ft	
\$0	\$0.00	\$1.5886	\$0.00	\$0.00	
TOTAL PROPERTY TAX			\$0.00	\$0.00	TOTAL PROPERTY TAX









Indian Point Road Looking Easterly 1,580 +/- Feet Frontage



Canterbury Road Looking Southerly 913 +/- Feet Frontage